

• CHARFIELD MEADOW NATURE RESERVE

Escape to this secluded wildlife haven and discover lush meadows, rich with flowering plants. Throughout spring and summer, walk through spectacular daubs of colour and spot the many butterflies who congregate there.

2 CHARFIELD PLAYING FIELDS

This community green space also offers a playground and mixed use games area (basketball and football) and tennis courts. Charfield Memorial Hall overlooks the playing field and hosts plenty of activities and clubs every week.

3 WOTTON-UNDER-EDGE

Take a stroll through Wotton's bustling town centre and browse a diverse range of independent shops and art galleries. You can find everything from antiques and books to toys and clothes. Don't miss the Museum & Heritage centre and the Under the Edge Arts Centre.

Take in a movie at the cinema, a dip in the open air swimming pool or get active at the community sports centre (based at Katharine Lady Berkeley's School). There's fantastic food and drink too – whether you're shopping for a special dinner party of just your weekly groceries. With the Cotswold Way running right through the centre of the town, the area is a magnet for walkers throughout the year.

approx 1 hours walk / 20 mins cycle / 7 mins drive

4 WOTTON COMMUNITY PARC

Get your skates on and head to this 38 acre site featuring two all-weather sports pitches, a running trail, skate park, orchard and more. The Parc has been developed by Wotton Community Sports Foundation (WCSF) to provide sports and leisure facilities to Wotton and surrounding villages. You can also pick up a bargain at the regular car boot sales here here.

approx 35 mins walk / 10 mins cycle / 3 mins drive

5 WESTRIDGE WOOD

Explore this beautiful woodland that rises 220m above the breath-taking Severn Vale. Popular with walkers, trail runners, mountain bikers and horse riders, experience spectacular views across the river and across to Wales. Continue to the most westerly point and discover the Tyndale Monument – a hilltop tower that commemorates local hero William Tyndall, the martyred 16th century Bible translator. Walkers should allow themselves 2 hours to climb to the top.

approx 1.5 hrs walk / 30 mins cycle / 10 mins drive

© TORTWORTH FOREST CENTRE

Take part in this community project, based in South Gloucestershire, which improves lives by reconnecting people with nature, through conservation, wellbeing programmes, outdoor events, visitor days, courses and volunteering opportunities. Visit: tortwortharboretum.org

approx 35 mins walk / 11 mins cycle / 5 mins drive

LOWER WOODS NATURE RESERVE

Get deep into nature at one of the largest ancient woodlands in the south-west. Adventure through 700 acres of beautiful nature reserve that have remained largely unchanged for centuries. Journey through 23 woodlands and spot butterflies, birds and carpets of wildflowers, including bluebells and purple orchids.

approx 45 mins walk / 15 mins drive

a South Gloucestershire Council and Travelwest project. This map was produced by Around Your Way,

information and additional copies of this guide. We are also able to post printed copies of the latest bus timetable

Travelwest team at: transport.policy@southglos.gov.uk to learn more about the Around Your Way project, please email the If you have any questions about transport in your area, or would like

GET IN TOUCH



clerk@charfieldparishcouncil.gov.uk interesting Public Rights of Way within Charfield Parish then email: If you're interested in helping maintain the many beautiful and

VOLUNTEER FOOTPATH WARDEN

village. Visit: charfield.org/stjames † StJamesCharfield and improve the grounds of St James' Church for the benefit of the Typically meeting every 6 weeks, this group helps to conserve, maintain,

Discover more at travelwest.info/aroundyourway

THE GREAT OUTDOORS IN

ESCAPE OUTSIDE & EXPLORE

Lose yourself in woodland and explore spectacular natural

havens on your doorstep. Be immersed in history as you explore the medieval Lower Woods Nature Reserve, or

discover ancient trees at the Tortworth Forest Centre.

picking up lunch in bustling Wotton-under-Edge.

Let the kids run wild at the Charfield playing fields before



CHARFIELD

CHURCH CHARFIELD FRIENDS OF ST JAMES

Visit: charfield.org/cuguc f cuguc projects which improve the local environment.

f Search: CharfieldVillageForum

and non-profitable events happening in or near Charfield. Facebook forum. It's also a good place to promote charitable

CHARFIELD VILLAGE FORUM

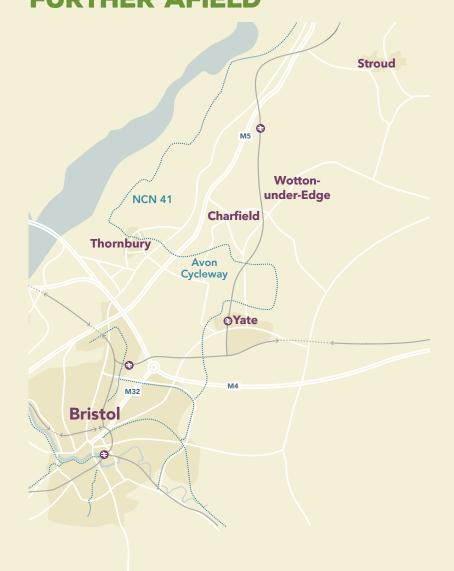
more. Visit: chartield.org website, with links to relevant local happenings, village news and A helpful overview of all things Charfield can be found on this

CHARFIELD COMMUNITY WEBSITE

living in Charfield. Visit: charfield.org/chadra to nurture a sense of community and improve the lives of those As well as putting out a seasonal newsletter, the association work







improve Charfield's green spaces. Lend your time and skills to Join this independent, not-for-profit, voluntary organisation to

CLEAN UP GREEN UP CHARFIELD

Weigh in with your comments on local matters in this online

local council. Visit: charfieldparishcouncil.gov.uk Stay informed on local news and information provided by the

CHARFIELD PARISH COUNCIL



and clean up after your dog.

remember to respect the area. Please put any litter in bins When visiting the parks, playgrounds and green spaces,

oneyou.southglos.gov.uk/move-more/walking like to search for recommended walking routes at We've marked out pathways on the map, but you might

Many of the green spaces are wheelchair accessible. enter and open to the public at all times, except for allotments. Most of the outdoor spaces highlighted on the map are free to

ACCESSING THE GREEN SPACES

view nature, learn about local history, or just get from A to B. you to explore. Unfold to discover the best places to walk, cycle, Charfield and the surrounding area are bursting with places for

WITH THIS OUTDOOR GUIDE TO CHARFIELD GET TO KNOW YOUR NEIGHBOURHOOD

across the West of England.

PLAN YOUR JOURNEY

Use the Travelwest Journey Planner to plan your journey, where you can find the best routes for different modes of transport, and view real-time information about buses, cycling, park & ride and trains. This travel tool was designed specifically for the South West and contains comprehensive, regularly updated information relating to your area that you will not find in any other online map. Visit journeyplanner.travelwest.info to get your journey started

Visit travelwest.into – the one-stop website for travel information

offers, including free bus tickets, cycle training, expert guided

of this map online, where you can also access our range of free

Visit travelwest.info/aroundyourway to view an interactive version

DISCOVER ONLINE & TRAVELWEST

walks, electric vehicle tasters, motorcycle training, and much more.

LIVE BUS TIMES

No more waiting around at the bus stop thanks to a range of bus checker apps - just install on your phone or tablet and you can get live information about when your next bus arrives. There are many bus checker apps available, and you can also use some of them to buy tickets. To find the best one for you, visit: travelwest.info/bus/real-time-information-apps

CAR CLUBS


Don't want to own a car, but need to use one on demand? Join a car club: for a monthly or annual fee, you can borrow a car and pay only for the hours you use - you won't be responsible for expensive servicing and maintenance costs. For more info, visit: travelwest.info/drive/car-clubs

ELECTRIC VEHICLES

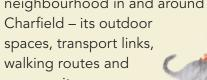
With a rapidly expanding network of charging points, and discounts available to buy all types of electric and plug-in hybrid cars, vans and motorcycles, there has never been a better time to switch. Visit: travelwest.info/electric-vehicles

CAR SHARE

Save money, reduce driving stress, and meet new people by car sharing. Find out more at: travelwest.info/driving/car-sharing



Keep on exploring at travelwest.info/aroundyourway



neighbourhood in and around Charfield – its outdoor spaces, transport links, walking routes and community.

This guide is your starting

point for getting to know the

Produced in partnership with:

travelwest* South Gloucestershire







